City of Fort Lauderdale Planning and Zoning Department



Historic Resources

January 2009
Compiled by Patricia Garbe Morillo, Planner III
and Delvis D. Anes, Planner Intern

HISTORIC RESOURCES IN THE CITY OF FORT LAUDERDALE

PHOTOGRAPHS

- I. INDIVIDUAL SITES
- **II. HISTORIC DISTRICTS**
- **III. NATIONAL REGISTER SITES**

TEXT

SUMMARY DESCRIPTIONS

INDIVIDUAL HISTORIC RESOURCES AND LOCALLY DESIGNATED HISTORIC LANDMARKS IN FORT LAUDERDALE

There are 54 indi vidual landmarks that are spread throughout the City. They include parks, a swing bridge, a trading post site, hotels, businesses, transportation hubs, residences (lar ge and small), firehouses, schools, and churches. A unique site is a pedestal located on Las Olas Boulevard. Sites are listed by Map number. See Map. #22



Name:

North Side School

Address: 120 NE 11 ST

Year Built: 1926

Use: School

Designation: 5/7/1996 Local

Map # 1

North Side School - designed in the high Mediterranean Revival Style with enrichments by architects Sutton & Routt of Vin cennes, Indiana and Ho Ilywood, Florida, contractor John Olsso n. In 1959, an addition was desig ned by Fort Lauderdale architect V ictor Larson.



Warfield Park

Address:

1010 N Andrews AV

Year Built: 1911

Use: Park

Designation: 4/1/1989 Local

Map # 2

Warfield Park – the oldest platt ed city park in Broward County, named for Davies Warfield President of the Seaboard Airline Railway.



Name:

North Woodlawn Cemetery

Address:

1901 NW 9 ST

Year Built: 1926

Use: Cemetery

Designation: 9/4/1996 Local

North Woodlawn Cemetery — Cemetery for pioneer black families and their descendents including Rev. Alfred L. Pugh pastor of Piney Grove Baptist Church, Sylvia Alridge civic leader and employment agency owner.



Victoria Courts

Address:

713 NE 17 RD

Year Built: 1928

Use: Private Residence

Designation: 6/18/1996 Local

Map # 4

Victoria Courts Multiple Property Designation - built ca. 1926-28 by Victoria Park developer Alfred Kuhn. Victoria Co urts cottages are vernacular in design, but differ in design details.



Name:

Victoria Courts

Address: 715 NE 17 AV

Year Built: 1928

Use: Private Residence

Designation: 6/18/1996 Local



Victoria Courts

Address:

711 NE 17 RD

Year Built: 1928

Use: Private Residence

Designation: 6/18/1996 Local

Map # 6



Name:

Victoria Courts

Address:

711 NE 17 AV

Year Built: 1928

Use: Private Residence

Designation: 6/18/1996 Local



Victoria Courts

Address:

706 NE 17 RD

Year Built: 1928

Use: Private Residence

Designation: 6/18/1996 Local

Map # 8



Name:

Victoria Courts

Address:

707 NE 17 AV

Year Built: 1928

Use: Private Residence

Designation: 6/18/1996 Local



Victoria Courts

Address: 700 NE 17 AV

Year Built: 1928

Use: Private Residence

Designation: 6/18/1996 Local

Map # 11



Name:

Victoria Courts

Address:

1711 NE 17 RD

Year Built: 1928

Use: Private Residence

Designation: 6/18/1996 Local



Seaboard Air Line Railway Station

Address:

200 SW 21 TER

Year Built: 1926

Use: Train Station

Designation: N/A Local

Map #12



Seaboard Air Line Railway Station

Seaboard Air Line Railway Station (The Tri-Rail/Amtrak station) - The historic building is a one story Spanish Eclectic structure with stucco-clad walls and a barrel tile roof. It was one of about 40 stations built ca. 1926 for the railroad.



David E. Oliver House

Address: 231 SW 8 AV

Year Built: 1924

Use: Private Residence

Designation: 12/8/1996 Local

Map #13

David E. Oliver House – designed by Francis Luis Abreu, ca. 1925; Georgian Revival in style with a central pavilion, Spanish details and a hipped roof with metal shingles.



Name:

Bryan Homes (Chart House Restaurant)/ River House Restaurant

Address: 301 SW 3 AV

Year Built: 1903

Use: Restaurant

Designation: 4/18/1989 Local

Map #14

Bryan Homes (River House Restaurant) – originally two houses i.e t he Tom Bryan house (east) and the Reed Bryan House (west). Built by Ed King of rusticated and rock faced concrete block made on site, with large open porches



Harmon Monument– West Side School (Sailboat Bend)

Address:

301 SW 13 AV

Year Built: 1924

Use: Monument

Map # 15

West Side School- Harmon Monument detail



Name:

West Side Grade School- Harmon Monument (Sailboat Bend)

Address:

301 SW 13 AV

Year Built: 1922

Designation: 7/1/1998 Local

Map #15

Home of it Broward Historical Commission

West Side School- Harmon Monument – designed by architect John Pete rman, Mediterranean Revival style, flat roof with parapets, stucco wall cladding. The monument was originally a drinking fountain



West Side Fire Station (Sailboat Bend)

Address:

1022 W Las Olas Blvd

Year Built: 1927

Use: Fire House Museum

Designation: 2/19/1991 Local

Map #16

West Side Fire Station – designed by Francis Luis Abreu T-shaped footprint, Spanish tile gable ro ofs, hexagonal entry to wer, stucco wall claddin g, arched triple window with salomonicas, Spanish tile wall panel and cast stucco elaborations.



Name:

South Side School

Address:

701 S Andrews AV

Year Built: 1922

Designation: 7/19/2006 National

5/7/1996 Local

Map # 17

Rehabilitation in Progress as a Recreation Center

South Side School – designed by John Peterman, Spanish Eclectic style, flat roof with parapets, stucco wall cladding, decorative vigas and tiles.



Richard Baxter House Creona Riverside Park Residence

Address: 701 SW 12 AV

Year Built: 1914

Use: residence

Designation: Local

Map # 18

Richard Baxter House (Creona/Riverside) – One story, side-gabled, wood framed vernacular with wood siding, shed dormers and a small gabled entry porch.



Name:

Croissant Park Admin. Bldg

Address:

1421 S Andrews AV

Year Built: 1922

Use: Retail/ Office

Designation: 5/5/1998 National/ Local

Map # 19

Croissant Park Administration Building – built as the Placide na Administration building; two stories with a one story extension, stucco over concrete block, flat roof with parapet, chamfered corner (2 story section) stepped parapet connecting one and two story sections and a toweret at the northeast corner of the second story parapet.



Walter E. Peale- Dixie Water Plant

Address:

1500 S State RD 7

Year Built: 1926

Use: Water Plant

Designation: Local

Map # 20

Walter E. Peele—Dixie Water Plant – Mediterranean Revi val water plant designed by the firm of Weideman and Singlet on built to provide for the expansion of the city's population in 1920s



Name:

Snow-Reed Swing Bridge & Tender House /Eleventh Avenue Bridge (Sailboat Bend)

Address: SW 11 AV

Year Built: 1924

Designation: Local

National Register Pending

Map # 21

Snow-Reed Swing Bridge – The 1925 Snow-Reed Bridge is the oldest operating metal pony truss swing bridge in the state of Florida. It was manufactured by the Champion Bridge Company of Wilmington, Ohio and installed by the Qu inn and P owell Construction Company of Fort Lauderdale. Hugh Quinn, of Quinn and Powell, was the long time agent of the Champion Bridge Company.





Las Olas Pedestal

Address: Las Olas Blvd

Year Built: 1925

Use: Pedestal

Designation: 1/19/1996 Local

Map #22

Detail Plaque, Las Olas Pedestal Depicts original gateways

Las Olas Pedestal – built as the base for a gateway to W.F. Morang's Las Olas Isles development.



Pace Furniture/ Archeology Museum

Address: 201 SW 1 AV

Year Built: 1926

Use: Retail

Designation: Late 1970s Local

Map # 24

Old Bus Station/Tibbets Building - ca. 1925-26 building, designed as a bus terminal by Pal m Beach archit ect, Marion Sims W yeth; conceived as a three-story Sp anish Eclectic design with Be aux Arts details. After the 1926 hu rricane, the design was cut back to one story and the ornamentation simplified.



Name:

Old Bus Station/ Tibbets Building

Address: 201 SW 1 AV

Year Built: 1926

Use: Retail

Designation: Late 1970s Local

Map #23

Pace Furniture/Archeology Museum – this building was originally two stores with a party wall that were at some point combined into one storefront. The street facing galleries are not original.



Name: Bivens Hotel / Colonial Hotel

Address: 211 SW 1 AV

Year Built: 1922

Use: Retail

Designation: Late 1970s Local

Map # 25

Bivens Hotel/Colonial Hotel – built for the Bivens family in 1922, the hotel is Spa nish Colonial in style with a street front arcade with decorative tile paving. The building has been considerably altered.





Alfred & Olive Thorpe House

Address:

1001 NE 2 ST

Year Built: 1950

Use: Private Residential

Designation: National Register 11/1/2007

Map # 26

Thorpe House Interior

Imagine living in a pre-fabricated house made of 3000 steel enamel-finished parts! Manufactured in an automobile/airplane factory in Ohio it was shipped and assembled on site in Fort Lauderdale!

Alfred & Olive Thorpe House – Built in 1950, this is a pre-fabricated house made of 3000 steel enamel-finished parts! Manufactured in an automobile/airplane factory in Ohio it was shipped and assembled on site in Fort Lauderdale!



Haehle House

Address:

315 SW 19 AV

Year Built: 1925

Use: Private Residence

Designation: 5/18/1999

Local

Map # 27

Haehle House – a small bungalow with front facing gable is a good example of the vernacular architecture of 1920s Fort Lauderdale.



Name:

Sam Gilliam House

Address: 11 SW 15 ST

Year Built: 1926

Use: Office

Designation: 5/18/1999 Local

3/29/2001 National

Map # 28

Sam Gilliam House – was built for lumberyard owner Sam Gilliam, one of the few members of the Republican Party among prominent Fort Lauderdalians in the early days of the town. It is a fine example of the Florida Mission style. The house was moved from its original site to save it from demolition.



Himmarshee Court Apartment / Dr. Harry Moon

Address: 717 SE 2 ST

Year Built: 1926

Use: Medical Office

Designation: 11/2/1992 Local

Map #29

Himmarshee Court - d esigned by prominent boom-time architect Fran cis L. Abreu for Mr. Pape, as a winter home with in come, the building is Mediterranean Revival in style. Built as an apartment building it was restored with additions and is now used as a medical office.



Name:

Van Orsdel King House/Caroline and Larry Groshart

Address:

1336 Seabreeze Blvd. A1A

Year Built: 1951

Use: Private Residence

Designation: 3/18/2003 Local

Map #30

Van Orsdel King House - architect William (Bill) Bigoney emphasized design strategies adapted to the climate; this house shows all of the technique es commonly used by Mr. Bigoney. The second owner of the house, Dr. Willard Van Orsdel King, was a medical entomologist, who had a distinguished military and civilian career.



William's House/ Gilda's Club

Address: 119 Rose DR

Year Built: 1926

Use: Non-Profit, Gilda's Club

Designation: 9/28/2005 Local

9/28/2005 National

Local Map # 31

William's House/Gilda's Club - Mediterranean Revival in style it was owned by Mrs. Anna C. Wil liams and later owned by E. Ge x Williams, who was then p resident of the Williams-McWilliams Ice Cream Co mpany. The house is presently owned by Gilda's Club of South Florida, a not-for-profit cancer patient support group.



Name:

Lester Hugh House/Russo/ Smith

Address: 615 NE 15 AV

Year Built: 1928

Use: Private Residence

Designation: Local

Map # 32

Lester Hugh House/Russo/Smith - is a one-story, wood frame, vernac ular (folk) house with a rectangular footprint. It is shown on the 1928 Sanborn Fire Insurance Map of Fort Lauderdale. Apparently, it was one of perhaps as many a s 10 similar houses built o n the street at the same time; now, it is the only one of three remaining.



Leonard Glasser Model Home/ Robinson/ Cobb

Address:

1109 NE 16 PL

Year Built: 1952

Use: Private Residence

Designation: 2002 Local

Map # 33

Leonard Glasser Model Home/Robinson/Cobb - Leonard Glasser, contractor/architect/developer, designed and built the house as a model home for his Land of Sun Homes, Inc. development.



Name:

Lauderdale Beach Hotel/ Las Olas Beach Club

Address:

101 S Ft Laud Beach Blvd

Year Built: 1936

Use: Condominium

Designation: Local

Map #34

Lauderdale Beach Hotel - The Lauderdale Beach Hotel was the first large resort hotel built on Fort Lauderdale beach. De signed by architect Roy M. France, built by James and Charles Knight. From June 1943 to January 1946, the U.S. Navy Radar and Range Finder School at the Hotel and the neighboring Trade Winds Hotel.



Harold Saar House/ William Taylor Home

Address:

1401 SW 1 ST

Year Built: 1941

Use: Private Residence

Designation: 6/17/2003 Local

Map # 35

Harold Saar/William Taylor - was permitted in April of 1941 shortly before the World War II wartime slowdown in construction. It is a one story, frame, side gabled, irre gular plan with a central porch recessed between two extensions. The house has a massed plan and is characteristic of the housing stock of the SBHD.



Name:

Smoker Park

Address:

2.2 Acres Parcel Between New River

Drive, SE 5 CT

Year Built: Plat prior to 1918

Use: Open Space

Designation: 9/8/1993 Local

Map #36

Smoker Park- part of one of the first subdivisions of Fort Lauderdale; Home sites for many promi nent pionee r families i ncluding Ed King, Blox ham Croma rtie and Fr ank Bryan, first Clerk of the Circuit Court.



Old Dillard High School

Address:

1001 NW 4 ST

Year Built: 1924

Use: Museum

Designation: 9/20/1991

National Register only

Map # 37

Old Dillard High School – the black community's first high school named for James Hardy Dillard a noted educator, presently operates as a museum for Black history.



Name:

St. Anthony School, Convent & Gymnasium

Address: 816 NW 3 ST

Year Built: 1926 (School)

Use: School

Designation: 9/26/1997

National Register only

Map # 38

Saint Anthony School – Designed by Francis Luis Abreu for Saint Anthony Parish, it is Mediterranean Revi val in style. The school was completed just before the 1926 hurricane struck. The school was largely undamaged and was a ble to provide emergency housing for storm refugees.



Bryan Building/ Shepard Building

Address: 220 SW 1 AV

Year Built: 1913

Use: Office

Designation: 10/30/1997 National &

Local

Map # 39

Bryan/Sheppard Building – built by pioneer developer Tom Bryan the building was one of the f irst to be con structed after the 191 2 fire that devastated downtown Fort Lauderdale. Unlike earlier wood frame buildings it was built of brick to be fire-proof.



Name: Stranahan House

Address: 335 SE 6 AV

Year Built: 1901

Use: Museum

Designation: 10/2/1973 National

6/5/2007 Local

Stranahan Campsite Local only: 6/5/2007

Map # 40

Stranahan House - is the oldest existing building in the Cit y of Fort Lauderdale. Fr ank Stranahan commissioned Ed King , the community's first contractor to build a proper residence on his lot. T he house is an excellent example of a type of folk archite cture indigenous to parts of the southern United States; it is an early 20th century version of a type of colo nial architecture found throughout the tropics. It is now u sed as a house museum.



Bonnet House & Bartlett Estate

Address: 900 Birch RD

Year Built: 1921

Use: Museum

Designation: 7/5/1984 National

11/19/2002 Local

Map #41

Bonnet House - Hugh Taylor Birch gave a near thirty-five acre parce I to his d aughter Helen and her husban d Frederick Bartlett as a home-sit e on the o ccasion of their wedding in 1919. Frederick Bartlett, an artist, designed the house and outbuildings. With his 2nd wife Evelyn's encouragement, Frederick undertook the decorative elaboration of the house, creating a unique structure.



Name:

New River Inn (H-1)

Address: 231 SW 2 AV HD

Year Built: 1905

Use: Museum

Designation: 6/19/1972

National Register

Map #42

New River Inn – the h otel building was built f or Philemon Bryan by Ed King next to a wood frame hotel build ing owned by Bryan. It is built of r ough faced concrete block (artificial stone) made on site u sing beach sand. It had twenty-five guest rooms, dining room, sewer and irrigation system a nd was lit with carbide lamps. It is now used as a museum of history.



Progresso Plaza

Address:

901 Progresso DR

Year Built: 1925

Use: Office/ Retail

Designation: 11/18/2003 Local

Map #43

Progresso Plaza - Progresso Plaza is one of the few remaining large commercial buildings from the 1925-1926 "Boom" in Fort Lau derdale. In August of 1926 a post office was opened in the building to serve the "New Town of Progresso. The building to serve the "New Town of Progresso. The building to serve the "New Town of Progresso".



Name:

Woman's Club

Address: 15 SE 1 ST

Year Built: 1917

Use: Private Club

Designation: 3/16/2004 Local

Map #44

Woman's Club - was built in 1916; designed by Miami architect August Geiger. Geiger introduced the Mediterranean Revival style to South Florida. The Woman's Club was the first architect-designed project in the City of Fort Lauderdale.



Escape Hotel/ Tiffany House

Address:

2900 Riomar ST

Year Built: 1951

Use: Former Hotel/ ALF

Designation: 10/19/2004 Local

Map #45

Escape Hotel/Tiffany House – th e old Escape Hotel is a 1951 Mid -century Mo dern structure. In 1948, contractor Bob Gill, of Gill Homes, was b ored with home building and decided to investigate Fort Lauderdale's other economy, to urism. The Escape was the first of Gill's tropical style resorts, featuring amenities such as tennis courts, the first hotel swimming pool, nine-hole pitch and putt golf and "name" entertainment.



Name:

Goulding / Dallas House

Address: 620 NE 3 RD

Year Built: 1925

Use: Dental Office

Designation: 6/21/2005 Local

Map #46

Goulding/Dallas House - The Goulding/Dallas House is an excellent and rare (in Broward County) example of the B ahamian or Miami Conc h house style. The original owners were Mr. and Mrs. R.L. Goulding. Mr. Goulding was principal of Fort Lauderdale Central High School; his wife, Katherine operated a day school on the first floor of the building, while she and her husband lived on the second floor.



Needham Estate

Address: 828 SE 4 ST

Year Built: 1925

Use: Private Residence

Designation: 11/16/2004 Local

Map # 47

Needham Estate - Needham House is one of five houses Francis Abreu houses built on the New River during the 1925 "boom" period. The first owner was John Wesley Needham manager of the Broward Hotel. In Later years the house belonged to Sheriff Walter Clark of Kefauver hearing fame. Clark entertained such notables as Franklin Roosevelt and Winston Churchill at the house.



Name:

Southern Bell Telephone Exchange Bldg/ The Exchange Bldg

Address: 115 NE 3 AV

Year Built: 1948

Use: Condominium

Designation: 1/18/2006 Local

Map # 48

Southern Bell Exchange Building – designed by Schult z & Armistead the Sout hern Bell Telephone Exchange building was built in 1948, the building was only three stories; upper stories were added at a later date.



Reed/ Manuel House

Address:

543 Victoria Park RD

Year Built: 1927

Use: Single Family House

Designation: 12/20/2005 Local

Ma # 49

Reed/Manuel House - built by Captain William J. Reed, a four-te rm ma yor of Fort Lauderdale and department store entrepreneur. In the lat e 1930s the home was sold to Colonel Thomas B. Manuel, also a Fort Lauderdale mayor and later the Chairman of the Florida State Turnpike Authority. A fine example of the vernacular or folk architect ure it also has significance as the home of two men who were important in the development of the town and the region.



Name:

Mary Cutler House

Address: 1500 NE 4 PL

Year Built: 1941

Use: Child Care

Designation: 12/20/2005 Local

Map # 50

Mary Cutler House - this handso me folk styl e house was built with day labor and without a g eneral contractor. It is possible, given the sop histication of the design, that the owner/builder purch ased plans from one of the many architectural services of that time.



Name: Phil Resnick

Address: 742 NE 17 AV

Year Built: 1948

Use: Single Family Residential

Designation: 11/7/2007 Local

Map # 51

Phil Resnick - This ma sonry verna cular one-story home is first listed in the 1944 Fort Lauderdale City Directory located in the Victoria Courts subdivision, the Resnick house was built much later than the designated cottages but references the cottages in style.



Name:

South Side Fire Station/ Tolber Law Office

Address:

700 S Andrews AV

Year Built: 1925

Use: Office

Designation: 12/20/2005 Local

Map # 52

South Side Fire Station – was built in the Spanish Eclectic style in 1925 as the second fire station for the City of Fort Lauderdale. The station served the Croissant Park development and other boom time developments on the south side of the city.



Annie Beck House

Address:

1329 N Dixie Hwy

Year Built: 1916

Use:

Designation: Local Pending

Map # 53

Anne Beck House built in 1916 it is a handsome example of a craftsman-style bungalow. Annie Beck and her husband Alfred were pioneer settlers and active in their community.



Name:

John Kirchner House

Address: 1610 NE 2nd CT

Year Built: 1928

Use: Residence

Designation: Local

Map # 54

John Kirchner House- This two-story apart ment building constructed in 1928 is a very good example of the Spanish Eclectic style of 1920s Fort Lauderdale.





Avis McSmith House and Kindergarten

Address:

611 NW 15th AV

Year Built: 1949

Use: Private residence

Designation: 2010 Local

Map # 55

The house is a good example of post war construction. Mrs. McSmith, an educator, opened one of the first kindergartens to serve the African American community of Fort Lauderdale.



Name: Coca Cola Bottling Plant

Address:

644 South Andrews Avenue

Year Built: 1939

Use: Formerly Commercial/Vacant

Designation: Local

Map # 56

Designed by Courtney Stewart in the Spanish Eclectic style this 2 story building with square tower was duplicated several times elsewhere in Florida as the iconic Coca Cola brand expanded manufacture and distribution throughout the state in the twentieth century.



Link Trainer Bldg.

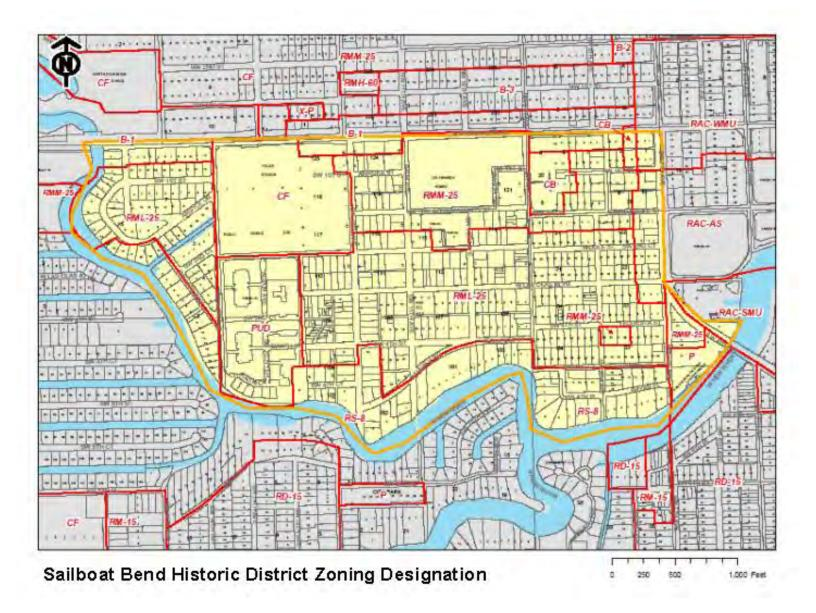
Address: 4050 SW 14 AV

Use: Museum Designation: 5/20/1998

National Register Only

Map#

Link Trainer Building – No map number. This is the U.S. Naval Air Station where World War II pilot s were train ed to fly the "TBM Avenger Aircr aft" using instruments. These torpedo bo mbers had folding wing s and were used on a ircraft carrie rs. The most famous graduate was former Pres. George Herbert Walker-Bush.



SAILBOAT BEND HISTORIC DISTRICT

The Sailboat Bend District is located in the southwestern section of the city. It is the largest of the three disstricts and has over 550 buildings. It is the old est neighborhood in the city and dates from the early 1900s until the 1950s. The majority of the houses are simple male male majority of the houses are simple male male male majority of the houses are simple male male majority of the houses are simple male majority of the houses are simple majority of the united States. The inventory also includes some larger homes located aloning the New River. There are several Key Contributing sites associated with the growth of this community including the Swing Bridge, the West Side Fire Station and the West Side School. These three sites are also listed as local individual landmarks. MAP 1.



Address: SW 8 AV



Address: 930 Tequesta ST/ SW 4th ST



Address: Palm Avenue



Address: Waverly RD



Address: 1125 Palm Avenue



Address: 407 Seminole Ave/ SW 12 AVE



Address: W Las Olas Blvd & SW 12 AVE



Name: West Side Fire Station

Address: 1022 W Las Olas Blvd



David E. Oliver House

Address: 231 SW 8 Ave



Name:

West Side School

Address: 301 SW 13 AV



Name:

Harmon Monument & West Side School

Address: 301 SW 13 AV



Name: Snow-Reed Swing Bridge/ Eleventh Avenue Bridge

Address: SW 11 AV

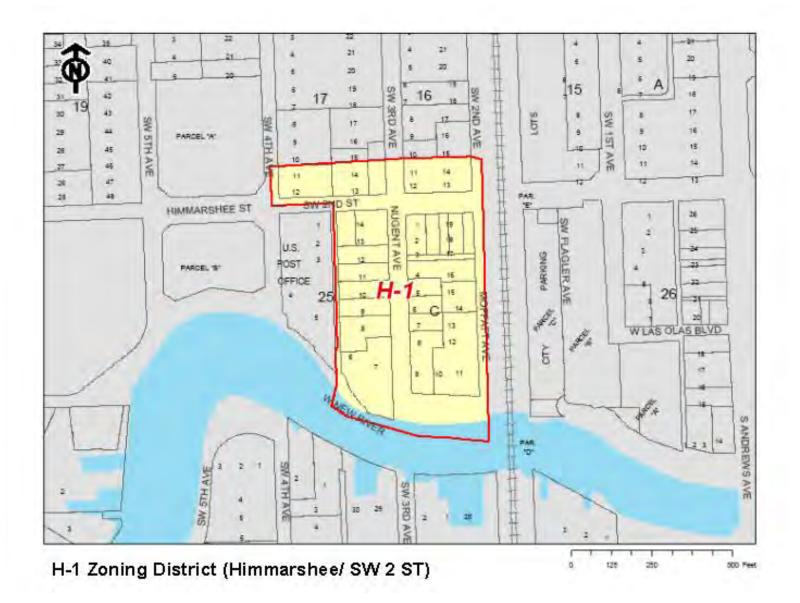


Address: 425 Palm AV



Name: Wave House

Address: 908 W Las Olas Blvd



HIMMARSHEE St./ SW 2nd AV. HISTORIC DISTRICT (H-1)

The Himmarshee Historic District is t he oldest sec tion of the commercial downtown. It includes early 20 to century businesses located along the north and south sides of Himmarshee Street. The district is bounded on the east by the railroad tracks, the New River on the s outh, and the west side of Nugent Ave. and portions of the north s ide of SW 2 nd St. There are about 17 pr operties here including the Fort Lauderdale Historical Society in the Hoch Heritage Center, the Philemon Bryan House, the King-Cromartie House and the rest ored New Riv er Inn which operates as an historical museum. In addition, the historic Bryant Homes operates as the River House Restaurant. A replica of the first Fort Laude rdale school house has been reconstructed within the district.

MAP 2.



Name:

New River Court

Address: 300 SW 2 St



Name:

Dicey Rileys

Address:

217 SW 3 Av



Name: **H1-Himmarshee Historic District**

Streetscape South Side Himmarshee St.



Streetscape, South Side Himmarshee St. Sidewalk



Name: Hoch Heritage Center/ Fort Lauderdale Historic Society

Address: SW 2 AV



Name:

Philemon Nathaniel Bryan House & King-Cromarte House

Address: SW 2 Av



Name:

King-Cromarte House & New River Inn (Museum)

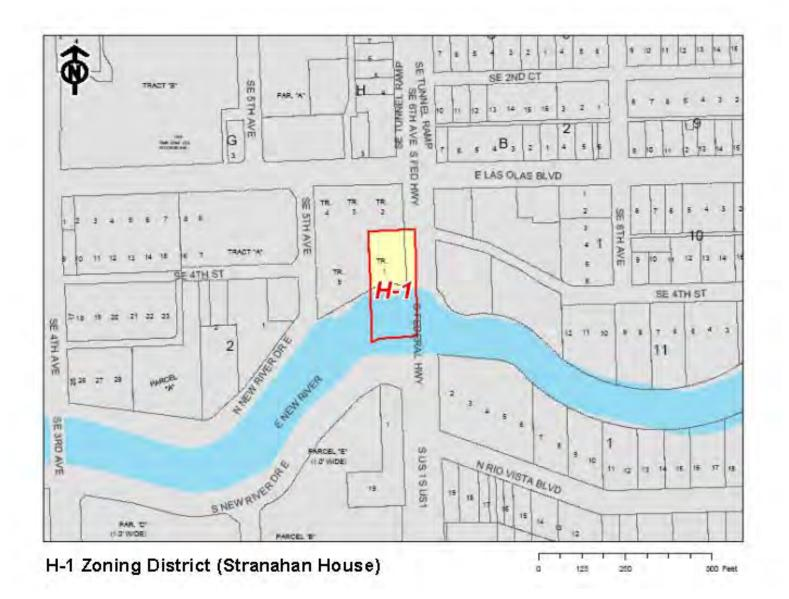
Address: SW 2 Av



Name: Bryan Homes/ Chart House Restaurant / River House Restaurant

Address: SW 3 Av





STRANAHAN HOUSE HISTORIC DISTRICT

In 1982 the City rezoned t he Stranahan House and property as an historic district in order to protect the property from development. MAP 3.



Name: Stranahan House

Address: 335 SE 6 AV

National Register of Historic Places

This register is the official Federal list of districts, si tes, building, structures and objects significant in American higher story, architecture, archaeology, engineering, and culture. They contribute to an understanding of the historical and culture foundations of the Nation. Standards for listing on this register are high.

Nine Historic sites in Fort Lauderdale are listed on the National Register of Historic Places. Two are pending;

Fort Lauderdale sites on the National Register of Historic Places:



Name: South Side School

Address: 701 S Andrews AV

Year Built: 1922

Designation: 7/19/2006 National

5/7/1996 Local

Map # 17

Rehabilitation in progress as a

Recreation Center



Name:

Croissant Park Admin Bldg

Address:

1421 S Andrews AV

Year Built: 1922

Use: Retail/ Office

Designation: 5/5/1998 National/ Local



Sam Gilliam House

Address: 11 SW 15 ST

Use: Residential

Designation: 5/18/1999 Local

3/29/2001 National

Map # 28



Name:

William's House/ Gilda's Club

Address: 119 Rose DR

Year Built: 1926

Use: Non-Profit, Gilda's Club

Designation: 9/28/2005 Local

9/28/2005 National

Map # 31



Name:

Old Dillard High School

Address:

1001 NW 4 ST

Year Built: 1924

Use: Museum

Designation: 9/20/1991

National Register only



St. Anthony School, Convent & Gymnasium

Address: 816 NW 3 ST

Year Built: 1926 (School)

Use: School

Designation: 9/26/1997

National Register only

Map # 38



St. Anthony Convent



St. Anthony Gymnasium



Bonnet House & Bartlett Estate

Address: 900 Birch RD

Year Built: 1921

Use: Museum

Designation: 7/5/1984 National

11/19/2002 Local

Map #41



Name:

Stranahan House

Address:

335 S Federal Hwy

Year Built: 1901

Use: Museum

Designation: 10/2/1973 National

6/5/2007 Local

Map # 40



Name:

New River Inn

(H-1)

Address:

231 Himmarshee HD (SW 2 AV)

Year Built: 1905

Use: Museum

Designation: 6/19/1972

National Register



Name: Link Trainer Bldg Address: 4050 SW 14 AV

Year Built: Use: Museum

Designation: 5/20/1998

National Register Only

Map # 53

This is the U.S. Naval Air Station where World War II pilots were trained to fly the "TBM Avenger Aircraft" using instruments. These torpedo bombers had folding wings and were used on aircraft carriers. The most famous graduate was former Pres. George Herbert Walker-Bush.



Name:

Snow- Reed Swing Bridge/ Eleventh AVE Bridge

Address: SW 11th AV

Year Built: 1924

Use: Bridge

Designation: National Register

Pending

Map # 21



Name:

Alfred & Olive Thorpe House


Address: 1001 NE 2 ST

Year Built: 1950

Use: Private Residential

Designation: National Register

11/1/2007



Thorpe House Interior

Imagine living in a pre-fabricated house made of 3000 steel enamel-finished parts! Manufactured in an automobile/airplane factory in Ohio it was shipped and assembled on site in Fort Lauderdale!